

Uttar Pradesh Journal of Zoology

Volume 45, Issue 19, Page 540-550, 2024; Article no.UPJOZ.4214 ISSN: 0256-971X (P)

# Pollution Profile of the Panvel Creek, Raigad, Maharashtra, India: Analysis of the Heavy Metal Contamination

# Leena N. Meshram <sup>a\*</sup> and Amisha A. Bhagat <sup>a</sup>

<sup>a</sup> Department of Zoology, Mahatma Phule Arts, Science & Commerce College, Panvel, Dist. – Raigad, Navi Mumbai – 410 206, Maharashtra, India.

#### Authors' contributions

This work was carried out in collaboration between both authors. Both authors read and approved the final manuscript.

#### Article Information

DOI: https://doi.org/10.56557/upjoz/2024/v45i194557

Open Peer Review History: This journal follows the Advanced Open Peer Review policy. Identity of the Reviewers, Editor(s) and additional Reviewers, peer review comments, different versions of the manuscript, comments of the editors, etc are available here: https://prh.mbimph.com/review-history/4214

Original Research Article

Received: 08/08/2024 Accepted: 16/10/2024 Published: 18/10/2024

# ABSTRACT

The concentration of heavy metal levels (Cd, Cu, Hg, Ni, Pb, and Zn) were assessed in water samples from Panvel creek, District Raigad, Maharashtra, West Coast of India. The heavy metals were analysed by using Inductively Coupled Plasma Atomic Emission Spectroscopy (ICP-AES). Results of the study reveal that, Cu, Ni, Zn, and Hg were detected in water samples of Panvel creek whereas Pb and Cd were not reported. Levels of Cu range from not detectable to 0.037 ppm whereas concentration of Ni varies from not detectable to 0.048. Zn is the only metal which is consistently detected at both the sites during all seasons whereas its values were moderately high (0.108 ppm) during the monsoon at both sites. Highest values were recorded for Hg, especially during the pre-monsoon. Highest levels of Ni and Zn were detected at both sites during monsoon season whereas Cu, Pb, Hg and Cd were not detected during monsoon at all sites. Further, Cu and Zn were detected during post-monsoon, while other metals such as Ni, Pb, Hg and Cd remain not

<sup>\*</sup>Corresponding author: Email: reply.leena@gmail.com;

*Cite as:* Meshram, Leena N., and Amisha A. Bhagat. 2024. "Pollution Profile of the Panvel Creek, Raigad, Maharashtra, India: Analysis of the Heavy Metal Contamination". UTTAR PRADESH JOURNAL OF ZOOLOGY 45 (19):540-50. https://doi.org/10.56557/upjoz/2024/v45i194557.

detectable. Zn was only heavy metal detected at both sites during all sampling seasons while Pb and Cd were absent from the water samples during all the seasons at all sites. Average concentration of heavy metals reported in Panvel creek was found to be in the order of Hg>Zn>Ni>Cu>Pb>Cd. Therefore, the coastal water from the Panvel creek is polluted by heavy metals. Absence of heavy metals like Pb and Cd is attributed to the waste discharged in the creek are free from these metals and is also beneficial to the coastal biota of the creek. Consistent occurrence of Cu, Ni, Zn, and Hg in Panvel creek should not be ignored considering their impact on the ecosystem and marine biota.

Keywords: Anthropogenic threats; heavy metals; marine water; Panvel creek; pollution.

# 1. INTRODUCTION

Bandara and Manage [1] reported that; heavy metals (HM) are a group of metals and metalloids with a higher density, and are persistent organic pollutants. Examples of HM are Aluminium (Al), Arsenic (As), Cadmium (Cd), Chromium (Cr), Copper (Cu), Iron (Fe), Lead (Pb), Nickel (Ni), Tin (Sn), and Zinc (Zn) [2]. Major sources of HM contamination in the environment include effluents from geological, pharmaceutical. industrial, agricultural, atmospheric. smelters. foundries. domestic, and other metal-based minina. industrial operations. HM exhibit widespread distribution, high hydrophobicity, prolonged persistence, and cause negative effects on the environment and human health at low concentrations [3].

According to Venkateswarlu and Venkatrayulu [4]; non-essential metals are regarded as markers of anthropogenic influence in the marine environment. Because of their toxicity and bioaccumulation capacity to in marine environment, they can cause hazardous effects on the fragile coastal region. Twenty potentially hazardous trace elements were detected in coastal water samples of Mahakam Delta, Kutai Kartanegara District, East Kalimantan, Indonesia. Metals, such as Cd, Hg, and Pb are toxic to living organisms even at low concentrations [5].

Rao et al [6] noted that; activities such as aquaculture, habitat destruction & fragmentation, oil and gas, pollution, shipping, and tourism and development are the main causes of coastal destruction and also are the main sources of metal pollution of the creeks and estuaries [7]. Marine ecosystem is contaminated with the HM produced from atmospheric deposition, geologic weathering, or industrial waste effluents. Some metals (Cu, Co, Zn, Fe, and Mn) play a crucial role in enzymatic and biological activity, but their elevated levels exert negative impact on marine fauna and human [8]. Sabarina et al [9] recorded that; creeks and estuaries receive significant anthropogenic inputs from point and non-point sources, metropolitan areas, tourism activities and industries. HM pollution in coastal area has been recognized as a serious environmental concern. Due to urbanization and industrialization, the coastal zones have become the natural sink for the release of HM rich effluents. In aquatic environment, HM deposit into the sediments, enter the marine trophic levels and pose a serious threat to coastal ecosystem with marine flora and fauna [10].

Fu and Xi [11] noted that; agriculture, cement energy plants. coal and bases. ship breaking/recycling, tanneries, textiles, etc. are the primary sources of contamination of the environment with HM. At very low levels of exposure, HM are hazardous to the physical and chemical functions of animals and can damage their several organs such as brain, liver, and reproductive organs [12]. HM contamination of the coastal environment is of great concern and cause adverse effects on marine health. Therefore, monitoring and assessment of HM from the coastal environmental protection is essential for management and planning of coastal ecosystem [13].

According to Bandara and Manage [1]; HM contamination of the environment occurs either by natural sources (volcanic eruptions and weathering) or by industrial sources (coal combustion in power plants, high-tension lines, metal refineries, microelectronics, nuclear power stations, paper processing industries, petroleum combustion, textiles, plastics, and wood preservation). Anthropogenic metal contamination in coastal and marine environments has toxic effects on aquatic living organisms; destroy natural ecosystems, and significant health risks to humans through consumption of contaminated seafood [14].

Mahalakshmi et al [15] revealed that: due to rapid industrialization and economic development in coastal region, heavy metals are introduced continuina to be to coastal environment around the world. Auto emissions, dredging activities, garbage dumps, industrial discharges, oil spills, and sewage effluents are some of the major sources of metal pollution of marine ecosystem [16]. Discharge of hot effluents in the coastal water by thermal plant and industries deteriorates guality of coastal water and also affects the planktons and benthos [17].

Mohamed et al [18] reported that; due to longlasting presence, toxicity, tendency to build up, and ability to strengthen biological effects, HM are harmful even at low concentration. Tidal currents and other movements of coastal water change the levels of HM and they are spread easily [19]. Heavy metal pollution is a great concern for the environment and human health, especially in developing countries. Due to anthropogenic activities, deep buried HM in the earth's crust have now been exposed in the air, agricultural soil and drinking water [20].

Jobaer et al [21] documented that, coastal water contaminated with heavy metals can cause changes in the physical, chemical, and biological properties of the water, and can also affect the behaviors and survival of marine organisms. Contamination of the marine environment by HM has been a major concern since they constitute a potential risk to a number of flora and fauna species, including humans, through food chains [22]. Assessment of the concentration levels of heavy metals in water is addressed to provide crucial information for environmental risk evaluations [23].

At present, Panvel creek is used as a natural sink to release the domestic waste, industrial effluent, urban run-off, and wastes of seafood industries. As a result, many toxic HM should be introduced into the creek which may affect the health coastal ecosystem and deteriorate the water quality. Further barring few reports [14, 16], no bibliographic data is available on comprehensive studies on the concentration of HM in coastal water of Mumbai and Navi Mumbai. Hence the present study is undertaken.

The aim of this study was to determine the heavy metals concentrations (Cd, Cu, Hg, Ni, Pb, and Zn) in water from Panvel creek of the Panvel creek in pre-monsoon, monsoon and postmonsoon season. The results obtained from this study would provide information for background levels of metals in the water of Panvel creek, contributing to the effective monitoring of environmental quality.

# 2. MATERIALS AND METHODS

# 2.1 Study Area

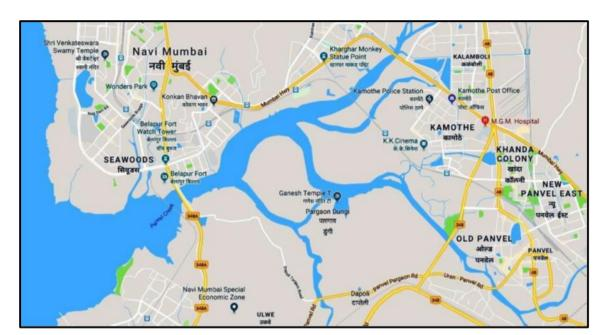
Raigad District (previously Geographically, known as Colaba District) (Lat. 18° 30' 56.88" N & Long. 73° 10' 55.92" E) with the population of 2,634,200, is one of the districts in Konkan division of Maharashtra. The district is bounded by Mumbai Harbour to the northwest, Thane district to the north, Pune district to the east, Ratnagiri district to the south and the Arabian Sea to the west. Raigad District occupies an area of approximately 7,152 km<sup>2</sup>, and has average annual precipitation as 3,884 mm. The mean temperature range is from 17.7-31.8°C. Raigad district is subdivided into 13 talukas, such as Raigarh, Kariat, Khalapur, Mahad, Alibag. Mangaon, Mhasla, Murud, Panvel, Pen, Roha, Shrivardhan, Sudhagad and Uran.

Panvel Taluka (Lat. 18° 59' 26.5668" N & Long. 73° 7' 0.6384" E) with the population of 750,236 (Census of India, 2021), has average annual precipitation of about 2,740.6 mm and temperature range is 22.6-34.2°C. It is surrounded by Karjat Taluka in East, Uran Taluka in West and Ambarnath Taluka in the North; the mountains of Matheran to the east, south east and outer regions.

Panvel is located in Raigad district of Maharashtra in Konkan region and is a node of Navi Mumbai city. Geographically, Panvel is near Panvel creek which opens up in Thane creek. Kalundre river flows across the city in the southwest region and opens up into Panvel creek. Panvel with a population of 180,464 (Census India 2011) is a highly populated city due to its closeness to Mumbai. It is situated on the banks of Panvel creek and is also surrounded by mountains on 2 sides.

# 2.2 Study Location

The Panvel creek (Lat  $18^{\circ} 58' 26.895''$  N to  $18^{\circ} 59' 58.432''$  N &  $73^{\circ} 1' 43.74''$  E to  $73^{\circ} 6' 48.269''$  E) is the tributary of Thane creek (Fig. 1). The creek is tide-dominated and the tides are semidiuranal. The average tide amplitude is 2.28 m. The flood period lasts for about 6-7 h and the



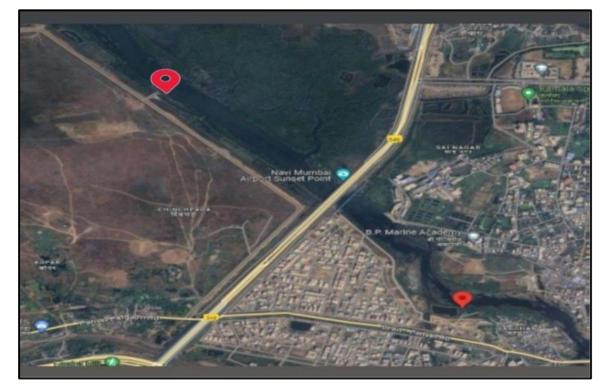


Fig. 1. Location map & satellite image of study area (Source: Google Map)

ebb period lasts for about 5 h. The average annual precipitation is about 3884 mm of which about 80% is received during July to September. The temperature range is 12-36°C, whereas the relative humidity remains between 61% and 86% and is highest in the month of August.

For present investigations, two study sites, namely Site I - Karanjade (Old Panvel)

(18°58'54.87911"N, 73°6'24.15522"E) and Site II (Chinchpada) (18°59'56.8" N 73°05'17.9"E) separated approximately by 10 km were selected. These sites were selected on the basis of their strategic locations for on-going construction of Navi Mumbai International Airport, industries, airport related infrastructural facilities and different anthropogenic activities along the entire coastal area.

- Karanjade (Old Panvel): Located near the public transport road bridge joining the Karanjade with Old Panvel. It is located in the vicinity of human settlement and was experiencing a tremendous pressure of growing population, urbanization, smallscale industries, public transport, disposal of municipal waste, aquaculture ponds, and settlement of small fishing crafts with derailing nets. Panvel creek at this site is characterized with rocky substratum with less coastal vegetation.
- Chinchpada: Located about 5 Km away from the site I and is comparatively less polluted site characterized by extensive mud flats with dense mangrove vegetation. Fishing activity is routinely conducted at this site and is the main source of livelihood for the local fishermen community. This site is very near to the ongoing construction of Navi Mumbai International Airport, and was subjected with pressure of dredging, land filling and earth moving on the large scale.

#### 2.3 Sample Digestion Process

Present study was conducted during the year 2022 and HM from surface water assessed during pre-monsoon, monsoon, and post-monsoon. Standard method prescribed by Binning and Baird [24] was followed for assessment of HM from surface water samples.

Surface water samples from the selected sites along Panvel creek were collected in an acid washed polyethylene bottles and immediately preserved by addition of few drops of concentrated nitric acid. 25 ml of acid preserved water samples were taken in a 100 ml beaker, 5 ml of concentrated nitric acid (HNO<sub>3</sub>) was added in it and the sample was evaporated in the hot plate for 15 to 20 minutes. After evaporation, again 5 ml of concentrated nitric acid were added, and the sample was evaporated until a dense white flame appears. After cooling, the sample was diluted up to 50 ml with de-ionized water. A blank was also digested using the de-ionized water as a reference material. The concentration of HM (Cd, Cu, Hg, Ni, Pb, and Zn) was studied by Inductively Coupled Plasma Atomic Emission Spectroscopy (ICP-AES). Statistical analysis has been done by one way ANOVA. The data set was tested for homogeneity of variance and for normal distributes. For all statistical tests, probability of p<0.05 was considered significant.

#### **3. RESULTS AND DISCUSSION**

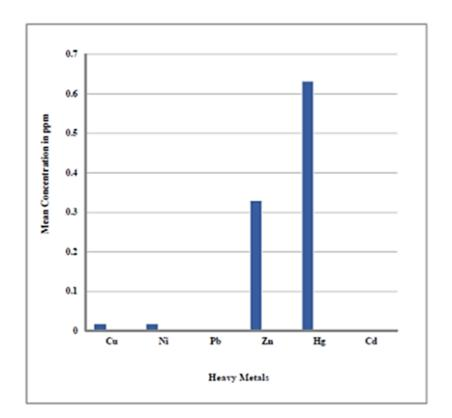
Results on assessment of levels of HM concentration in water samples from Panvel creek were presented in Table 1 and Fig. 2. It is observed that, Cu, Ni, Zn, and Hg were detected in water samples of Panvel creek whereas metals such as Pb and Cd were not reported. Zn was found to be the only HM among six HM present in water samples of both the sites during all the seasons: pre-monsoon, monsoon and post-monsoon. Among all the HM studied, highest concentration was noted for Hg (0.632 ppm) whereas concentration of Pb and Cd was be verv negligible. Average found to concentration of HM reported in Panvel creek was found to be in the order of Hg>Zn>Ni>Cu>Pb>Cd.

It is observed that, concentration of Cu ranges from not detectable to 0.037 ppm in water samples from both sites. Higher concentration of Cu was recorded in pre-monsoon (0.037 ppm at Site I and 0.036 ppm at Site II), whereas in monsoon it was not detectable at both the sites. Concentration of Ni varies from not detectable to 0.048 and highest values were recorded at Site I during monsoon. Slightly higher Ni was recorded during monsoon at both the sites whereas it is not detectable during post-monsoon at both sites. At both the sites, recorded values for the Pb are not detectable.

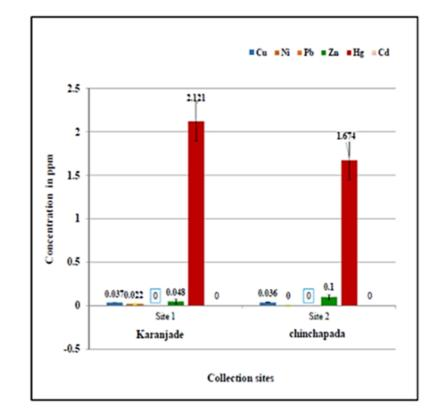
Table 1. Concentration of HM (ppm) detected in surface water from Panvel creek

Collection season	Sampling site	Concentration of heavy metals in ppm					
		Cu	Ni	Pb	Zn	Hg	Cd
Pre-	Site I: Karanjade	0.037	0.022	ND	0.048	2.121	ND
monsoon	Site II: Chinchpada	0.036	ND	ND	0.1	1.674	ND
Monsoon	Site I: Karanjade	ND	0.048	ND	0.108	ND	ND
	Site II: Chinchpada	ND	0.034	ND	0.108	ND	ND
Post-	Site I: Karanjade	0.017	ND	ND	0.017	ND	ND
monsoon	Site II: Chinchpada	0.016	ND	ND	0.042	ND	ND

ND = Not detectable

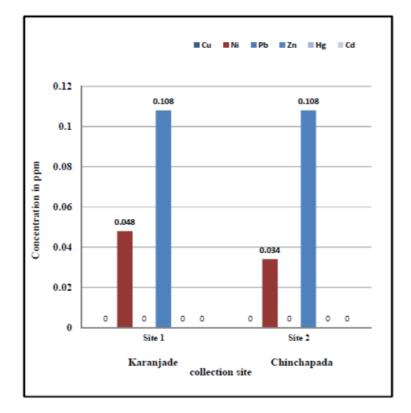


Mean concentration of HM in water

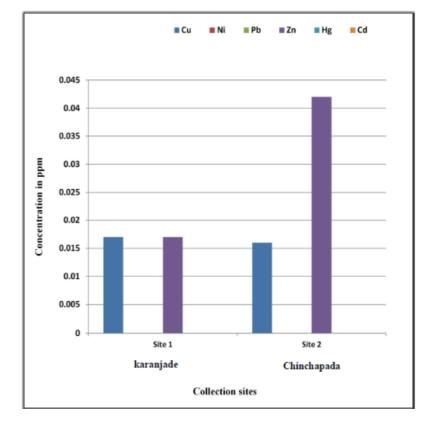


Meshram and Bhagat; Uttar Pradesh J. Zool., vol. 45, no. 19, pp. 540-550, 2024; Article no.UPJOZ.4214

HM concentration at Site I & II during pre-monsoon

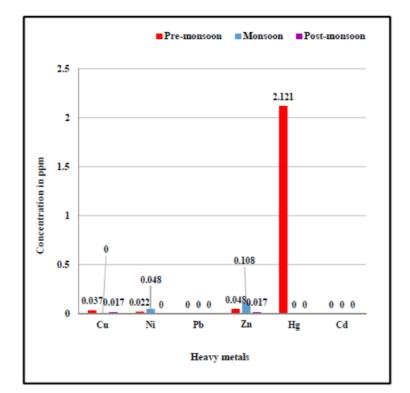


HM concentration at Site I & II during monsoon

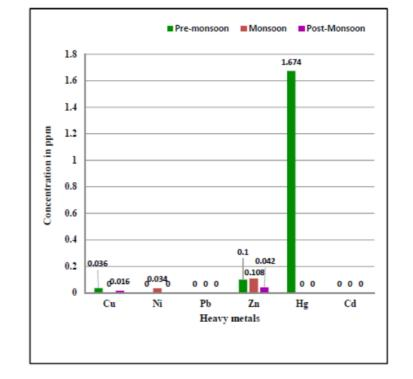


Meshram and Bhagat; Uttar Pradesh J. Zool., vol. 45, no. 19, pp. 540-550, 2024; Article no.UPJOZ.4214

HM concentration at Site I & II during post- monsoon



Seasonal HM concentration at Site I (Karanjade)



Meshram and Bhagat; Uttar Pradesh J. Zool., vol. 45, no. 19, pp. 540-550, 2024; Article no.UPJOZ.4214

Seasonal HM concentration at Site II (Chinchpada)

Fig. 2. Mean and seasonal concentration of HM in water from Panvel creek

Zn is the only metal which is consistently detected at both the sites during all seasons whereas its values were moderately high (0.108 ppm) during the monsoon at both sites. In post-monsoon the recorded values were slightly lower in the range of 0.017 - 0.042 ppm. During pre-monsoon, still lower values of Zn were detected. Among all the detected HM, highest values were recorded for Hg, especially during the pre-monsoon (2.121 ppm at Site I and 1.674 ppm at Site II). During remaining period of investigation, Hg values remain in the range of not detectable. Cd was not detected at both the sites for all seasons.

It is noticed that, highest levels of Ni and Zn were detected at both sites during monsoon season whereas Cu, Pb, Hg and Cd were not detected during monsoon at all sites. Further, Cu and Zn were detected during post-monsoon, while other metals such as Ni, Pb, Hg and Cd remain not detectable (Fig. 2). Zn was only heavy metal detected at both sites during all sampling seasons while Pb and Cd were absent from the water samples during all the seasons at all sites. Higher levels of Hg were noted during premonsoon while it remains not detected during monsoon and post-monsoon seasons.

At Site II, Zn is the only metal detected during all seasons while Pb and Cd were absent from the water samples during all the seasons. Hg was present in higher concentration during premonsoon season but was not detected during monsoon and post-monsoon seasons at site II. Ni was detected only during monsoon season at site II.

The highest concentration of Zn reported at both sites in all seasons could be attributed to the release of effluents from the industries manufacturing detergents, fertilizers, painting and dye, rubber, and wood preservative industries [1]. Effluents releasing from industrial belt from Taloja and Patalganga may play major role in releasing Zn containing waste into the creek. Further, release of effluents throughout the year into the creek may be correlated with these findings.

Moderately higher levels of Cu reported in the creek water are may be due to the discharge of industrial wastes from industries engaged in production of electroplating, metal refining and plastic. Not detection of Cu in monsoon is attributed to dilution of the waste due to monsoonal runoff and freshwater influx [9].

Detection of Ni in creek water could be due to discharge of industrial wastes from the factories manufacturing the batteries processing units, galvanization, metal refining, fertilizers, and painting industries [15].

Hermalin and Glory [10] reported that; HM can be introduced into the coastal environment via anthropogenic processes, natural and consequently causing potential danger to the coastal ecosystems. Levels of HM in water depend on physic-chemical parameters of water such as pH. electrical conductance, and salinity. Among all the detected metals, highest levels of Hg detected could be attributed to the effluents released from industries producing chloralkali plants, vinyl chloride monomer plants, coal slime water, oil refinery processes, dental amalgam, chemical plants, and leakage from contaminated soils [21].

Findings of the study are in agreement with the findings of HM in coastal waters by Mehta and Amin [14] coastal water Vasai region, Mumbai; Sabarina et al [9] in seawater Pulau Indah, Selangor, Malaysia; and Rao et al [6] in coastal sea water, east coast of Andhra Pradesh, India. Results of the study suggest that the coastal water from the Panvel creek is polluted by HM. The creek water frequently receives HM contaminants from different industrial sources. Consistent occurrence of Cu, Ni, Zn, and Hg in Panvel creek should not be ignored considering their impact on the ecosystem and marine biota.

# 4. CONCLUSION

The findings of this study revealed that occurrence of Cu, Ni, Zn, and Hg in creek water indicates that the creek receives industrial wastes containing heavy metals throughout the year. Therefore, if concentration of these heavy metals continues to increase, the toxicity will also increase, thus affecting the entire food chain within the marine ecosystem. It is recommended that, for the protection of coastal ecosystem of Panvel creek, illegal discharges into the tributaries of Panvel creek should be properly monitored. Wastes and effluents from various sources should be properly treated before they are released into the coastal environment near the Panvel creek. This is the first and only original work from the study area, hence results of the study could be taken as baseline data for further assessment of the creek water quality parameters and for its better management.

# **DISCLAIMER (ARTIFICIAL INTELLIGENCE)**

Authors hereby declare that NO generative Al technologies such as Large Language Models (ChaGPT, COPILOT, etc.) and text-to-image generators have been used during writing or editing of manuscripts.

# ACKNOWLEDGEMENTS

The authors are grateful to Hon. Prin. Dr. Ganrsh Thakur, Principal, Mahatma Phule Arts, Science & Commerce College, Panvel, Dist. – Raigad, for encouragement and support. Authors are thankful to the Head, Department of Zoology for providing necessary facilities for the present work. Special thanks are due to the faculties, Department of Zoology for valuable suggestions and fruitful discussions on the study topic.

# **COMPETING INTERESTS**

Authors have declared that no competing interests exist.

# REFERENCES

- 1. Bandara Kumudu RV, Pathmalal Μ Manage. Chapter heavv metal contamination in the coastal environment and trace level identification. In: Marine Pollution Recent Developments. IntechOpen. 2022; 1-16. DOI:http://dx.doi.org/10.5772/intechopen.1 06653.
- Sankar R, Sachithanandam V, Thenmozhi C, Sivasankar R, Sai Eleangovan S, Yuvaraj E, Marimuthu N, Mageswaran T, Sridhar R, Ananthan G. Integrated assessment of heavy metal contamination in water, sediment and marine organisms from Southeast Coast of India. Indian J. Mar. Sci. 2018;47(6):1274-1289.
- Harahap Arman. Analysis of heavy metals in water and sediment in Singkep Island Coastal Waters. International Journal of Science and Environment. 2012; 67-73.
- Venkateswarlu Vardi, Chenji Venkatrayulu. Assessment of heavy metals in water of selected places of Nellore coast of Andhra Pradesh through atomic absorption spectroscopy. SSR Inst. Int. J. Life Sci. 2019; 5(5): 2387-2392. DOI:10.21276/SSR-IIJLS.2019.5.5.3.
- 5. Iwan Suyatna, Sulistyawati, Adnan Adnan, Muhammad Syahrir, Ghitarina Ghitarina,

Abdunnur Abdunnur, Syahrul Saleh. Heavy metal levels in water and fish samples from coastal waters of Mahakam Delta, Kutai Kartanegara District, East Kalimantan, Indonesia. AACL Bioflux, 2017;10(5):1319-1329.

- Rao Rushinadha K, U Sreedhar, K Sreeramulu. Spatial variation of heavy metal accumulation in coastal sea water, east coast of Andhra Pradesh, India. International Journal of Applied Research. 2016;2(12): 394-399.
- Rozirwan, Shahnaz Ajeng Fatimah Az-Zahrah, Nadila Nur Khotimah, Redho Yoga Nugroho, Wike Ayu Eka Putri, Fauziyah, Melki, Fitri Agustriani, Yusni Ikhwan Siregar. Ecological risk assessment of heavy metal contamination in water, sediment, and polychaeta (*Neoleanira Tetragona*) from coastal areas affected by aquaculture, urban rivers, and ports in South Sumatra. Journal of Ecological Engineering. 2024;25(1):303–319. Available:https://doi.org/10.12911/2299899 3/175365.
- Lakshmanna B, Jayaraju N, Sreenivasulu G, Lakshmi Prasad T, Nagalakshmi K, Pramod Kumar M, Madakka M, Vijayanand P. Evaluation of heavy metal pollution from coastal water of Nizampatnam Bay and Lankevanidibba, East Coast of India. Journal of Sea Research. 2022; 186: 102232.

Available:https://doi.org/10.1016/j.seares.2 022.102232.

- Sabarina Md Yunus, Zaini Hamzah, Ab Khalik Wood, Ahmad. Assessment of heavy metals in seawater and fish tissues at Pulau Indah, Selangor, Malaysia. AIP Conf. Proc. 1659, 050007; 2015. Available:https://doi.org/10.1063/1.491687 7
- Hermalin P, Glory M. Assessment of heavy metal distribution of coastal water of Thoothukudi – Gulf of Mannar. Golden Research Thoughts. 2016;6(3): 1-10.
- 11. Fu Z, Xi S. The effects of heavy metals on human metabolism toxicology: Mechanisms and methods. 2020; 30(3): 167-176.
- Gayathri V, Revathi K. Seasonal variations of heavy metal distribution in waters and green mussels of Ennore and Royapuram estuaries, Tamilnadu, India. Nat. Env. & Poll. Tech. 2013;12(3): 483-486.

 Nindyapuspa Ayu, Achmad Chusnun Ni'am. Distribution of heavy metals (Cu and Fe) in sea water of Gresik coastal area. E3S Web of Conferences 31, 04012. 2018;1-3. Available:https://doi.org/10.1051/e3sconf/2

Available:https://doi.org/10.1051/e3sconf/2 0183104012.

- 14. Mehta BH, Amin CS. Heavy metal contamination of water in coastal and inland areas of Vasai region, India. Res. J. Chem. Environ. 2008; 12(2): 30-35.
- Mahalakshmi N, Revathy K, Raghunathan C. Distribution of heavy metal in marine water and sediment of Bay of Bengal off Ennore seacoast subjected to different pollution loads by environment, North-east Coast of India. J. Exp. Zool. India. 2012;15(2): 387-394.
- Behera PR, Bharti V, Ahirwal SK, Purushothaman CS, Vennila A. Assessment of heavy metals distribution in a coastal environment of Versova coast, Mumbai, India. Indian J Geo-Mar Sci. 2021; 50(12): 1058-1065.
- Jayasingam P, Sampathkumar P. Analysis of heavy metal in parangipettai and pondicherry coastal waters, southeast coast of India. International Journal of Scientific Engineering and Science. 2017; 1(3): 1-4.
- Mohamed A El-Sawy, Madelyn N Moawad, Ahmed R Elgendy, Ahmed R Hassan, Ahmed M Ibrahim. Environmental risk assessment for heavy metals contamination in seawater and sediments from the western coast of Suez Gulf, Egypt. Egyptian Journal of Aquatic Biology & Fisheries. 2023; 27(6): 653 – 669.

- Mok WJ, Ghaffar MA, Noor MIM, Lananan F, Azra MN. Understanding climate change and heavy metals in coastal areas: A macroanalysis assessment. Water. 2023;15:891. Available:https://doi.org/10.3390/w150508 91
- 20. Gupta Vidhu, Kanhaiya Lal, Mahima Uttreja. Contamination of Heavy Metals in India Health Effects and Remediation Measures. The Energy and Resources Institute (TERI). 2019; 23.
- Jobaer Md Alam, Maksud Kamal ASM, Md Kawser Ahmed, Mahfujur Rahman, Mahmudul Hasan, Sad Al Rezwan Rahman. Nutrient and heavy metal dynamics in the coastal waters of St. Martin's island in the Bay of Bengal. Heliyon, 2023; 9: e20458. Available:https://doi.org/10.1016/j.heliyon.2 023.e20458.
- 22. Boran Muhammet, Ilhan Altınok. A review of heavy metals in water, sediment and living organisms in the black sea. Turk. J. Fish. Aquat. Sci. 2010: 10: 565-572. DOI: 10.4194/trifas.2010.0418.
- Wang Zaifeng, Xinyang Li, Kun Meng, Min Xu, Zhenglei Xie. Identification of heavy metal pollution in estuarine water and sediments in China's Haizhou Bay. Pol. J. Environ. Stud. 2024; 33(3): 2861-2876.

DOI: 10.15244/pjoes/175301

24. Binning K, Baird D. Survey of heavy metals in the sediments of the Swartkops River Estuary, Port Elizabeth South Africa. Water SA. 2001; 27: 461-466.

**Disclaimer/Publisher's Note:** The statements, opinions and data contained in all publications are solely those of the individual author(s) and contributor(s) and not of the publisher and/or the editor(s). This publisher and/or the editor(s) disclaim responsibility for any injury to people or property resulting from any ideas, methods, instructions or products referred to in the content.

© Copyright (2024): Author(s). The licensee is the journal publisher. This is an Open Access article distributed under the terms of the Creative Commons Attribution License (http://creativecommons.org/licenses/by/4.0), which permits unrestricted use, distribution, and reproduction in any medium, provided the original work is properly cited.

Peer-review history: The peer review history for this paper can be accessed here: https://prh.mbimph.com/review-history/4214